Investigation Challenges and Risk-Based Justification for No-Action Response

Prince of Wales Island, Alaska

By John Bingham, PE

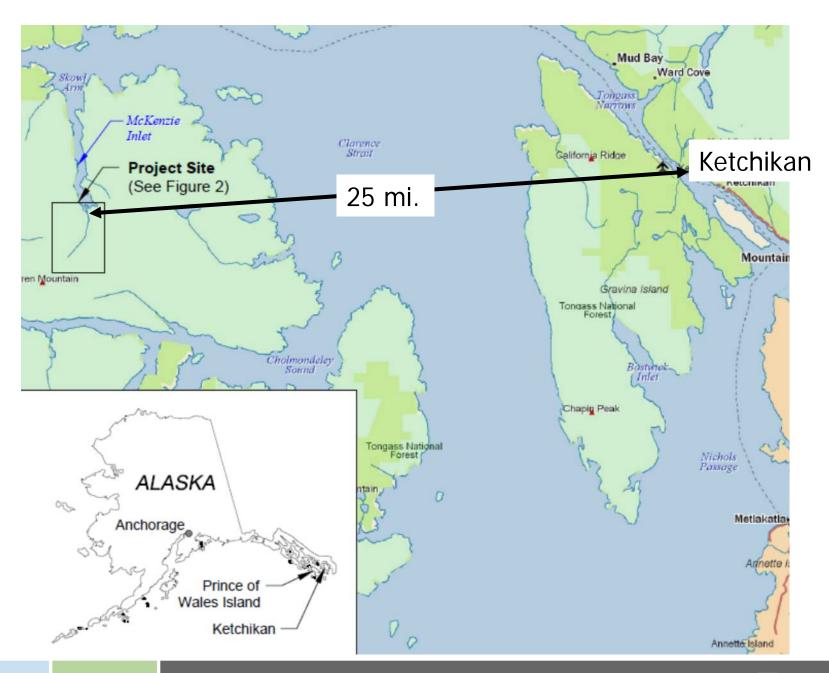


Is No Action Ever a Cleanup Action?



Summary

- Site Background & Mine History
- Project Background, Goals, & Approach
- Site Investigation Findings
- Engineering evaluation & cost analysis (EE/CA) remedial alternatives
- CERLA comparison → Does No Action protect environment?

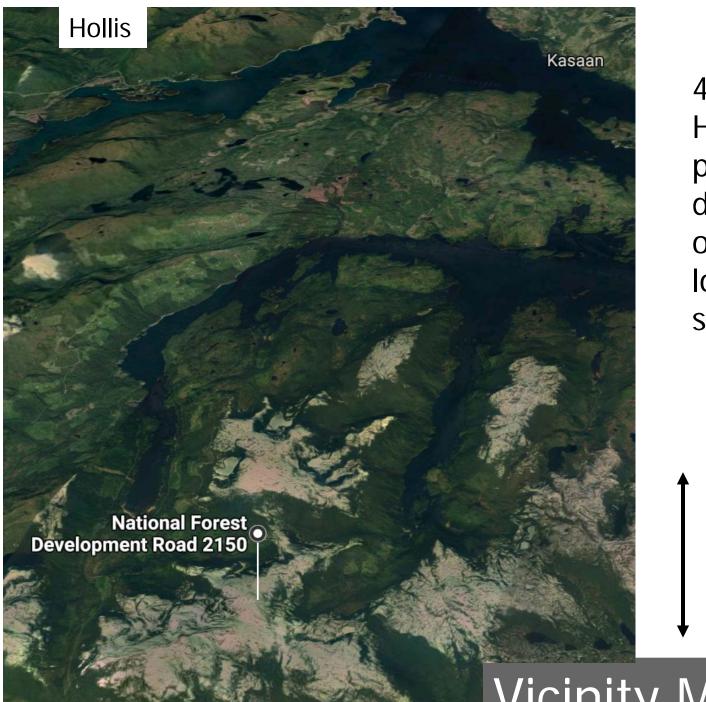


Vicinity Map

II HARTCROWSER

Site Background

- Remote site in Tongass National Forest
- Climate:
 - Avg. annual precip./snow ~105"/~45"
 - Avg. summer/winter temps. ~45-65°F/~27-42°F
- Ecology:
 - Mature/sensitive habitat: alpine, muskeg/bog, forest, wetland, riparian, & aquatic
 - Salmon in lower Omar Ck, not upper (falls)
- Geology: Mineralized zones Fe & Cu sulfides in host rock
- Hydrology: Omar Ck glacial basin with steep slopes

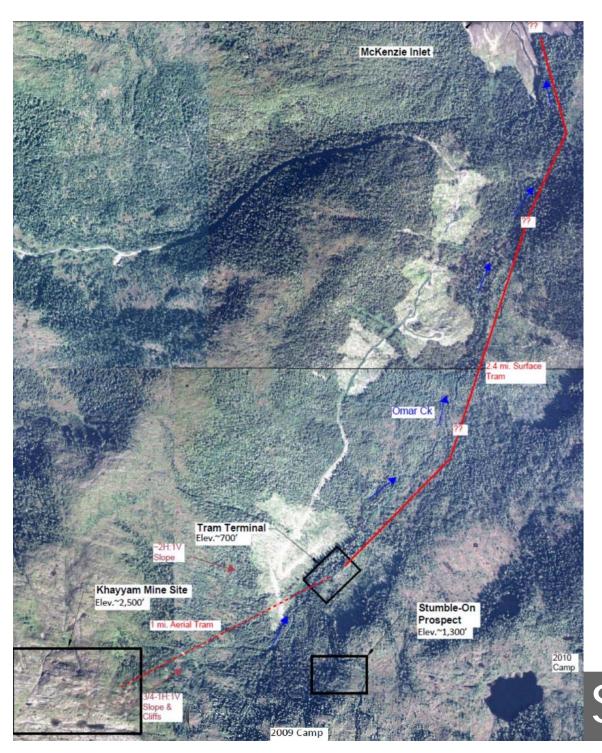


48 mi from
Hollis (140
people) on
ditched,
overgrown
logging road &
steep hike

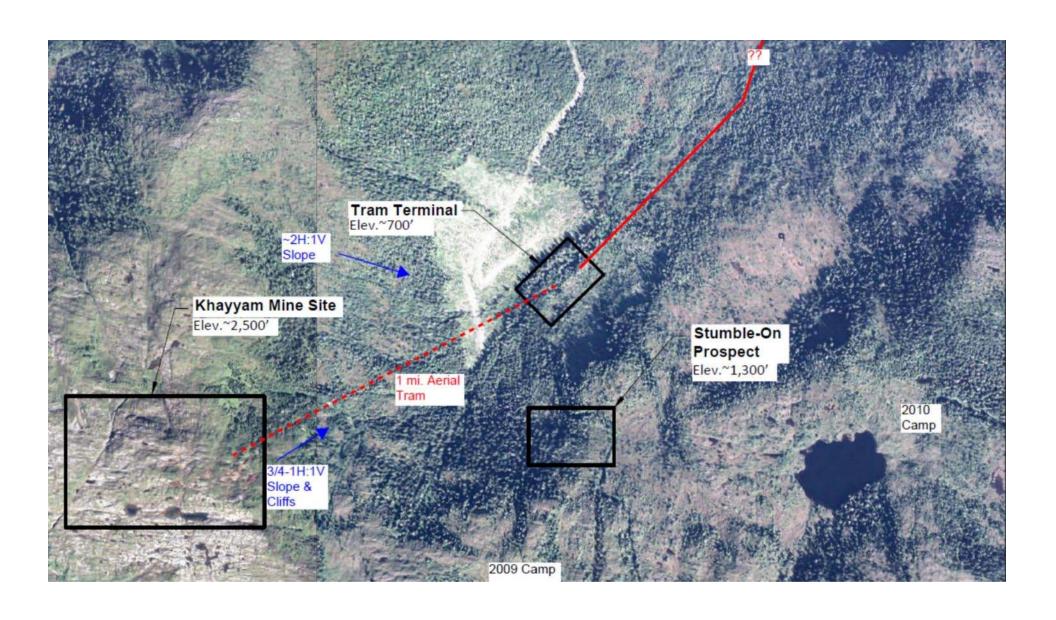
4 Mi

Vicinity Map

HARTCROWSER

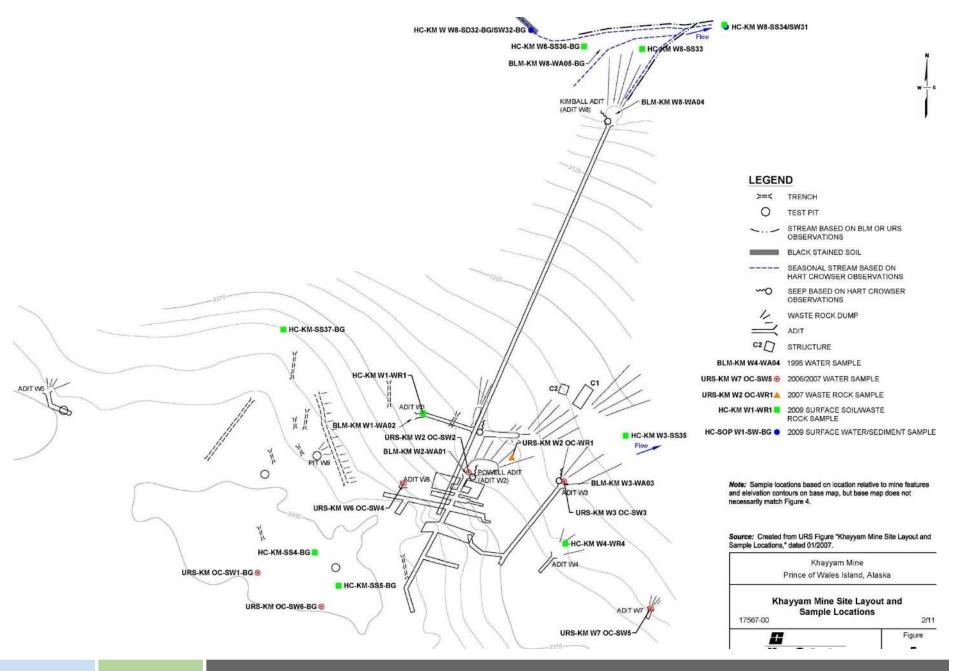


Site Map ## HARTCROWSER



Mine History

- Found 1899, operated 1901- 1907
- 4,100 tons of Cu, Ag, Au ore mined, transported by tram to shipping terminal
- 3 Current Mine Areas:
 - Khayyam Mine: 8 adits, <u>AMD</u>, waste rock
 (WR) piles, exploration trenches
 - Stumble-On Prospect: 4 adits, <u>WR</u>, acid mine drainage (AMD)/'black' stained soil
 - Tram Terminal: by Omar Ck, ore piles,
 'black' stained soil in a depression



Khayyam Mine Site





Khayyam Mine

EE HARTCROWSER




Khayyam Mine Adit W2 HARTCROWSER



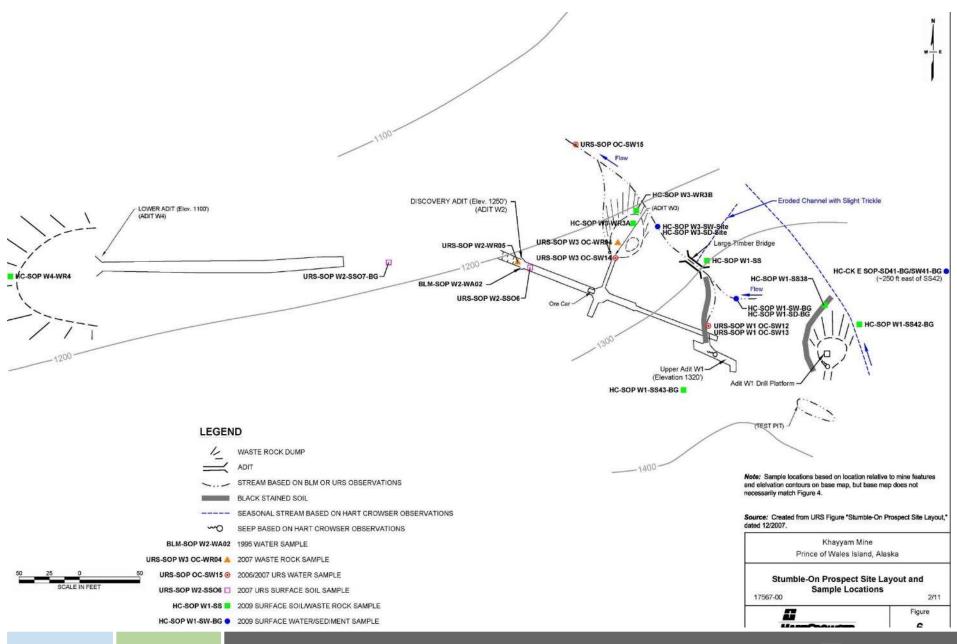
Omar Ck Drainage from W2





Khayyam Mine Adits





Stumble on Prospect

II HARTCROWSER



Adit W3

Stumble on Prospect

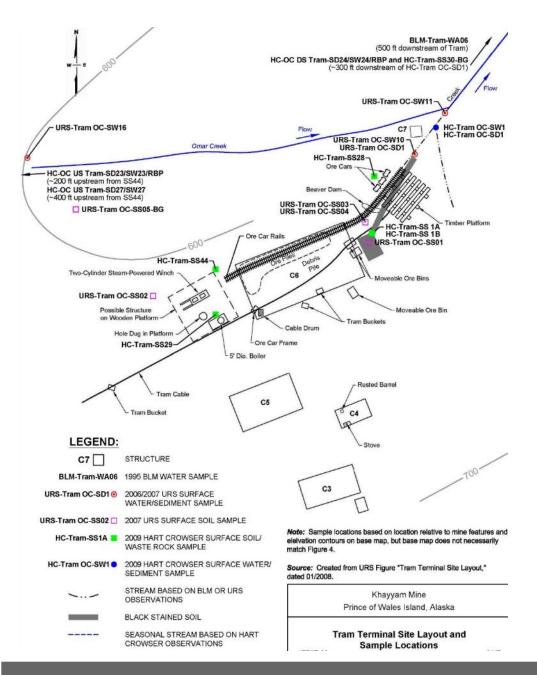




Black stained soil below Adit W1

Stumble on Prospect





Project Background

- Land Owner: US Forest Service (USFS)
- Prior Studies:
 - BLM 1995: mine inventory & water samples
 - 2008 PA/SI: site investigation & sampling
- Regulatory Framework
 - USFS is landowner & coordinating the work
 - <u>CERCLA</u> non-time critical <u>EE/CA</u> vs remedial investigation & feasibility study
 - Applicable or Reasonable & Appropriate Requirements (ARARs)
 - · Other regulations must be followed unless less protective

Project Goals

- Resolve data gaps from prior studies
- Collect enough data to statistically compare impacted and background locations
- Develop removal alternatives appropriate for current site conditions
- Compare EE/CA alternatives with CERCLA criteria

Project Approach

- Remote Site Investigation Challenges
 - Helicopter access or ~48mi from Hollis
 - Weather late June 2009 vs late Aug. 2010
 - Waste rock, soil, surface water, "sediment" sampling
 - Rapid bioassessment protocol (RBP)
- Streamlined Risk Assessment
 - Human health
 - Ecological risk assessment
- Develop/compare EE/CA alternatives



Site Investigation Findings

- Metal COPCs (chemicals of potential concern)
 - Metals in groundwater not a concern since incomplete exposure pathway (2008 PA/SI)
 - Waste rock, soil, sediment, surface water <u>COPCs</u> determined with EPA statistical methods (ProUCL) & compared with background values
- Solid media chemical results:
 - Khayyam Mine(KM), Stumble on Prospect(SOP), Tram: waste rock, soil, ore pile > ADEC risk-based <u>screening</u> criteria (RBSC)
 - Some Omar Ck sediment d.s. of Tram > RBSC

Site Investigation Findings (cont'd)

- Surface water chemical results:
 - Khayyam Mine, Stumble on Prospect seeps:
 - Elevated metal concentrations > <u>RBSC</u>.
 - Ferric hydroxide precipitate (yellow boy) & field pH (2.8 – 6.7) indicative of <u>AMD</u>
 - Adit seeps mostly infiltrate near adits, but some go to small perennial tributaries of Omar Ck
 - Surface water & groundwater had no human health & ecological receptor complete pathways



Surface Water Flow Path

HART CROWSER

Steamlined Risk Assessment

- Human Health: no complete pathways for solid media or water
- Ecological:
 - 2 seasons of bug surveys in Omar Ck & reference creeks showed no adverse impacts to aquatic receptors despite some elevated metal concentrations in SW
 - Potentially complete pathways were identified for exposure of ecological receptors to solid media



RBP Bug Surveys

EF HARTCROWSER



RBP Survey Bug 'Lode'

II HARTCROWSER

EE/CA Alternatives

- 4 for soil, waste rock, and spilled ore:
 - Alt. 1 No Action
 - Alt. 2 On-site capping
 - Alt. 3 Consolidation in on-site repository
 - Alt. 4 Consolidation & dispose off-site

Alternatives Comparison by CERCLA

- Alt. 1 is recommended because:
 - It protects human health & env. because:
 - Recreational users likely would not drink the obviously impacted water from the adits
 - Low metal concentrations & limited extent in mine waste would be a low risk to recreationalists
 - Soil, mine wastes, surface water, adit water, and sediments do not pose a risk to local populations of ecological receptors
 - Some mine wastes with elevated metals would remain on site, but have low impacts


Alternatives Comparison by CERCLA (cont'd)

- Alts. 2, 3, & 4 are not recommended:
 - Alts. 2, 3, & 4 cost >> Alt. 1, & provide marginal risk reduction
 - Alts. 2, 3, & 4 address elevated metal concentrations in wastes, but have >> env. risk from construction impacts to sensitive habitat & marginal risk reduction
 - Logging ~17 acres
 - ~3.5mi. new roads, staging, cut/fill slope
 - Long re-establishment

- Temporary creek crossings in sensitive habitat
- Potential const. release

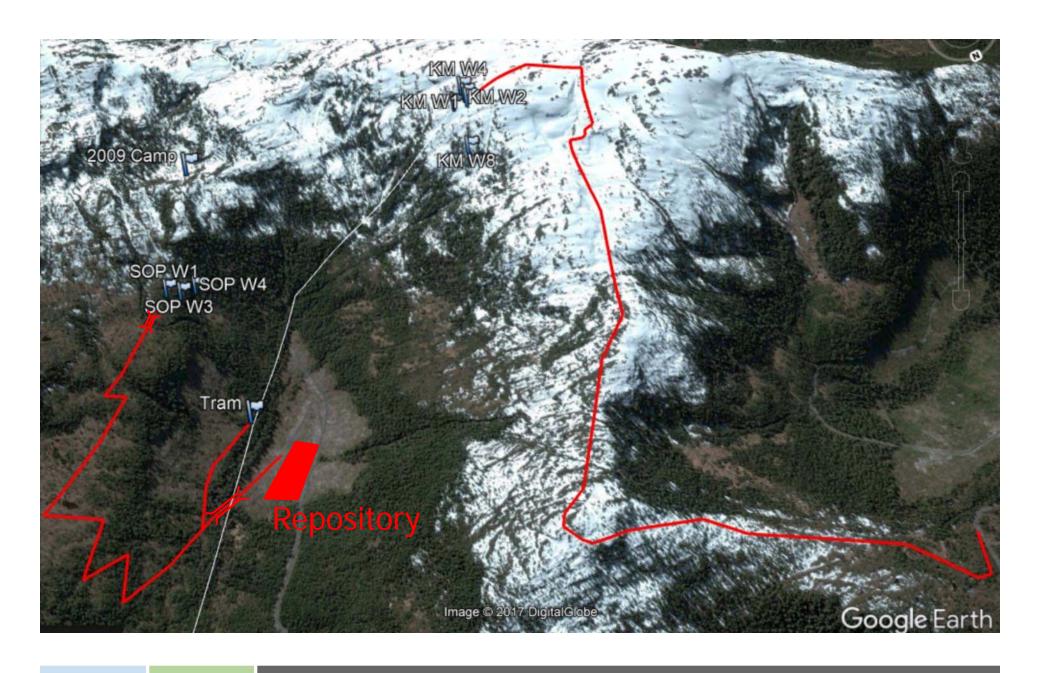
CERCLA Support of No Action

 CERCLA allows selecting a remedy not satisfying an ARAR if implementing it causes more risk to human health & the environment than other alternatives



No Action

IIHARTCROWSER



Conclusions

- No Action selected because:
 - Effects of release of existing <u>COPCs</u> (no human health & partial ecological risk)

Less Than

- Temporary & permanent impacts of construction in mature & sensitive habitat
- Caveats:
 - Remote site with mature & sensitive habitat
 - Need sufficient data to perform risk assessment
 - EE/CA is a Draft
- Risk assessment results & ARARs generally support the CERCLA No Action Alt.

Acknowledgements

- USFS
- Hart Crowser staff that <u>survived</u> the field work, weather, & lodging