The State of Mining in Nevada

27th Annual Mine Design, Operations & Closure Conference, May 5-9, 2019

Christine Olson, Ph.D.

Environmental Scientist III
Bureau of Mining Regulation & Reclamation
Nevada Division of Environmental Protection
colson@ndep.nv.gov
775-687-9406




Outline

- 1. Introduction Mining in Nevada
- 2. The Bureau of Mining Regulation and Reclamation
- 3. Regulation Branch
- 4. Closure Branch
- 5. Reclamation Branch
- 6. Mine Water Management Database



Introduction – *History* of Mining in Nevada



Introduction – History of Mining in Nevada

- Mining has played a central role in Nevada's economy since the discovery of gold and silver in the Comstock Lode in 1859, virtually ending the CA Gold Rush^{2,3}
- 1962, Newmont Mining discovered large Carlin deposit 50 mile wide by 40 mile long belt of gold deposits³
- Over 20 minerals mined in NV: gold, silver, copper, molybdenum, barite, gypsum, lithium, dolomite, turquoise, diatomaceous earth⁶
- 72% of U.S. gold production, 26% of U.S. silver production (2017) ²

Introduction – Future of Mining in Nevada



Introduction – Future of Mining in Nevada

From Mid-2000s Recession Until Now...a growing hub for technological innovation

- Data centers Switch
- Tesla Gigafactory
- Apple, Amazon

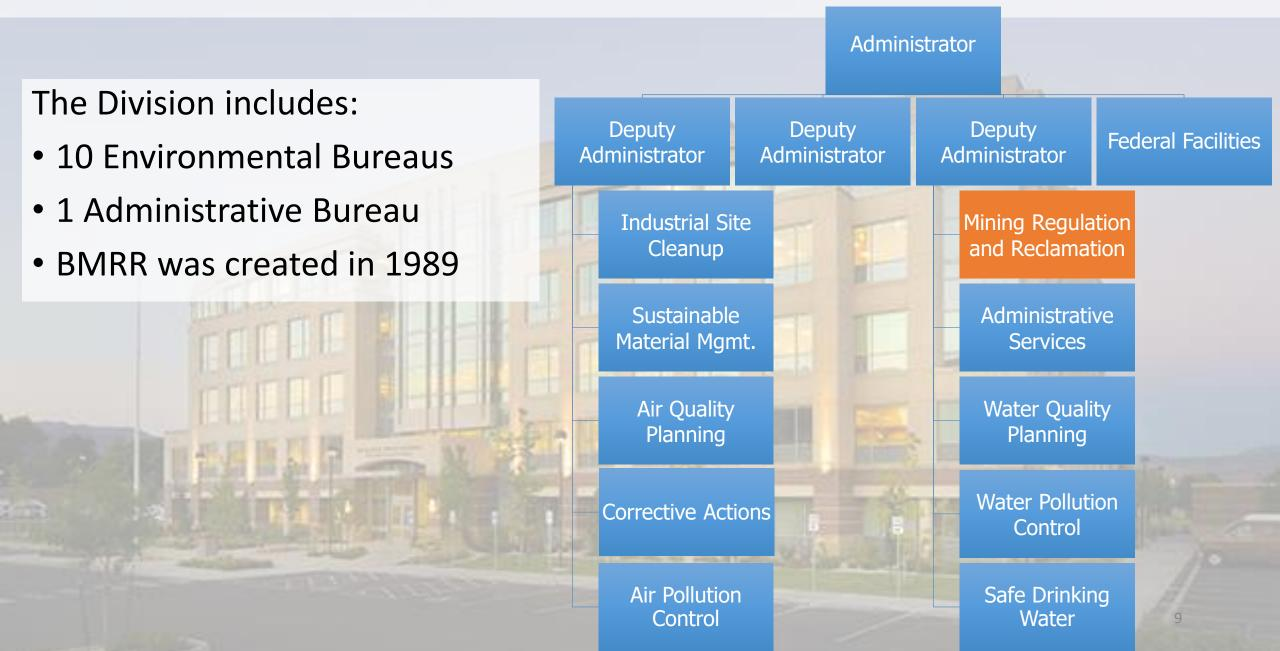
Major projects + overwhelming demands for technology means the Silver State and US are more reliant on mineral production than ever¹

- Plug-in cars use 3xs the amount of copper than a traditional vehicle
- Lithium-powered devices
- Silver is vital in renewable energies

Nevada mines produce 12% of the minerals consumed in the US⁶



2. Bureau of Mining Regulation and Reclamation (BMRR) Slide 9



2. Bureau of Mining Regulation and Reclamation (BMRR)

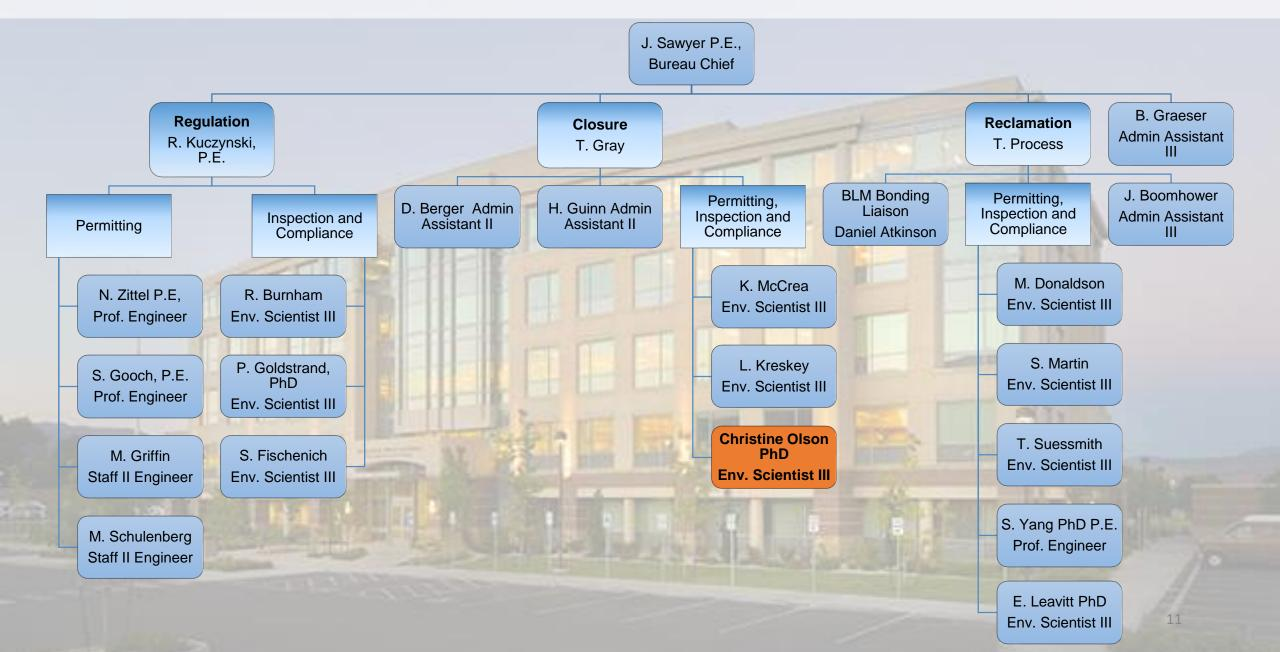
The Division includes:

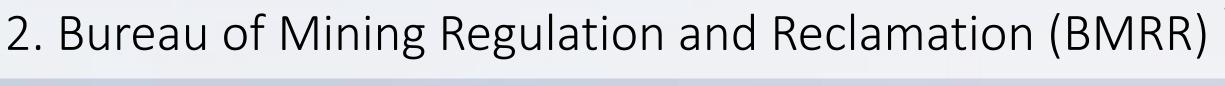
- 10 Environmental Bureaus
- 1 Administrative Bureau
- BMRR was created in 1989

"Preserve and enhance the environment of the State in order to protect public health, sustain healthy ecosystems, and contribute to a vibrant economy"

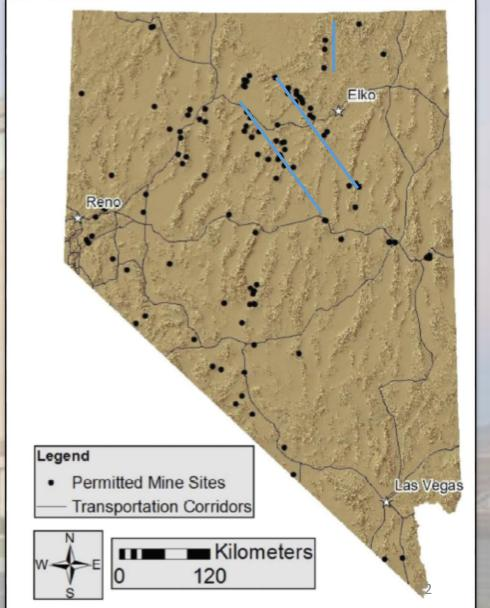


2. Bureau of Mining Regulation and Reclamation (BMRR)









3. Regulation Branch

- Prevent degradation to (ground and surface) waters of the State
- Administer mining regulations and State water pollution control law
- Govern site characterization, design, construction, and operation



Waste Rock & Ore Characterization

3. Regulation Branch

Water Pollution Control Permit Leak Detection Monitoring Wells Concrete Secondary Sump Collection Containment 60-mil + 80-mil HDPE Liner

3. Regulation Branch

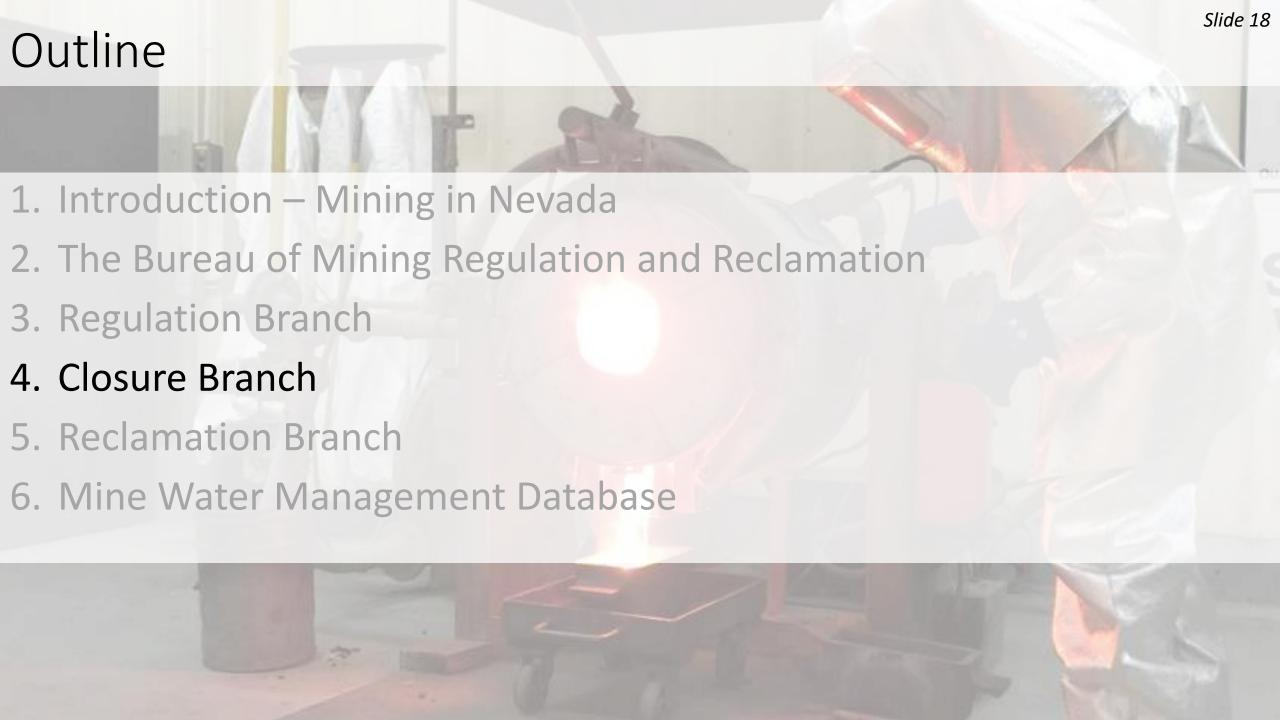


3. Regulation Branch

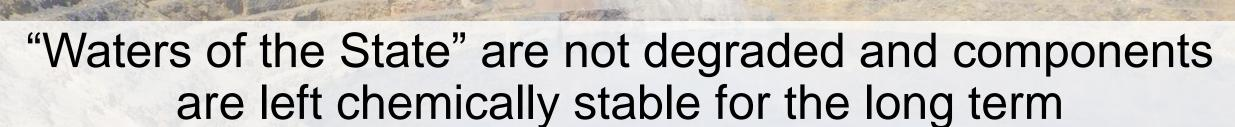
Quarterly WPCP Inspections

- ✓ Process Components
- ✓ Tanks, Piping, Solution Channels
- ✓ Solution Ponds
- ✓ Leach Pads
- √ Tailings Impoundments
- ✓ Truck shop
- √ Fuel/Wash Bays





4. Closure Branch



4. Closure Branch

Challenges For Final Closure

- Long-term active and/or passive treatment
- Process solution drain-down/disposal
- Pit lake water quality
- Acid rock drainage
- Groundwater contamination
- Long-term funding mechanisms

Pumpback well system



Contaminated

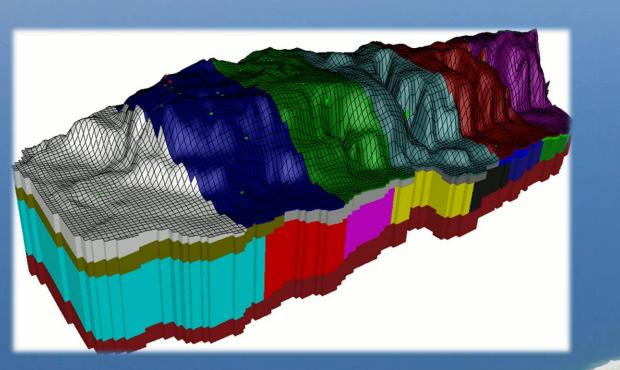




4. Closure Branch

Groundwater, Pit Lake, Geochemical Modeling

- Guidance documents on BMRR webpage: https://ndep.nv.gov/land/mining/
- List of approved software



Conceptual Model

GW/Pit Lake Model

Geochemical Model



Ensures mining and exploration projects are returned to safe and stable post mining productive land use

- Issue reclamation permits
- Oversee financial assurance
- 256 active reclamation permits





NV Standardized Reclamation Cost Estimator (SRCE): Agency approved EXCEL workbook file with standardized cost data

- https://nvbond.org/
- Standardized Process Fluids Cost Estimator (PFCE)
- Heap Leach Drain down Estimator (HLDE)



是一个一个一个一个一个一个一个一个一个一个一个一个一个一个一个一个一个一个一个	-		Charles Control	7 703		
*In millions \$	2005	2008	2011	2014	2017	2018
Bonds	248	214.0	998.9	1,680.7	2,070.5	2,176.3
Letters of Credit	254	618.1	413.4	434.9	395.1	402.7
CD/Cash	4	9.3	7.0	10.8	33.2	38.3
Corp Guarantee	204	182.0	183.0	198.5	140.9	140.9
USFS	10	12.5	13.3	22.0	21.9	21.9
Bond Pool	1	2.7	2.2	0.7	1.4	1.4
TOTAL	\$721	\$1,038.6	\$1,617.8	\$2,347.6	\$2,662.9	*\$2,781.5

Problem:

- Avg. monitoring locations per mine site: 30 (range: 2-156)
- Individual geochemical data records collected on quarterly basis per mine site: 73,000-110,000
- Quantitative analysis and distribution to stakeholders difficult, inefficient, lack

of analytical functionality



Solution:

- Electronic database and reporting
- Allows for advanced analysis including:
 - Determination of flow paths
 - Analysis of geochemical characteristics of surface and groundwater
 - Determination of regulatory compliance

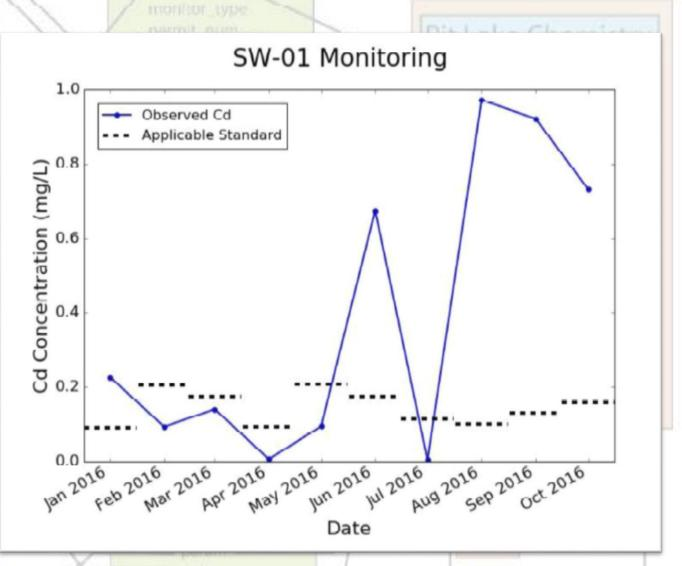


Figure 3. Newman, 2017

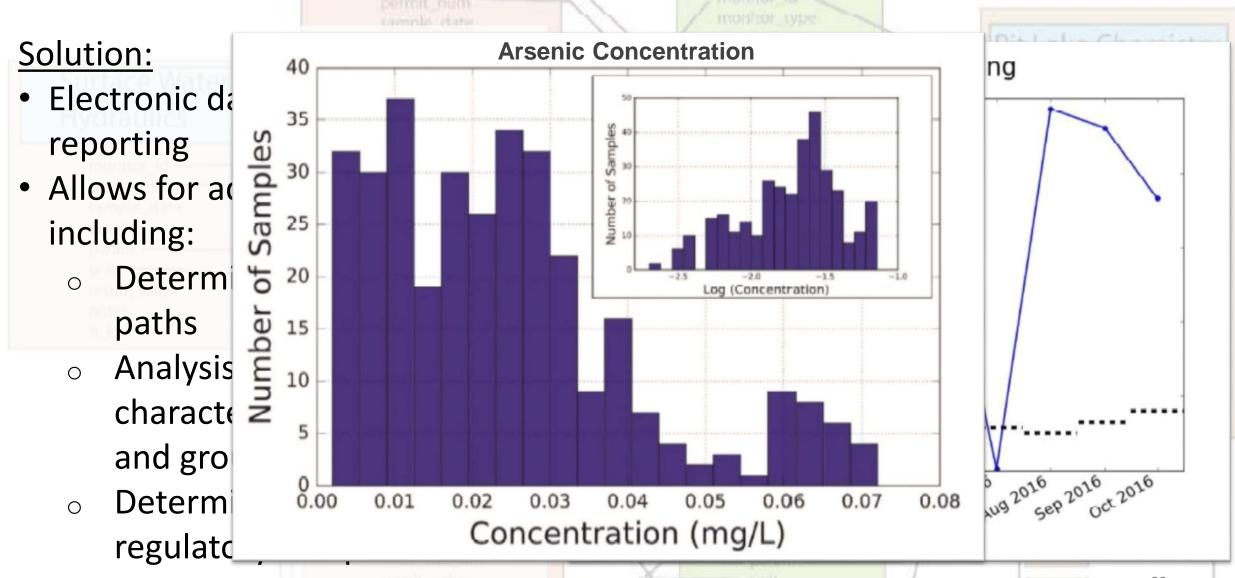
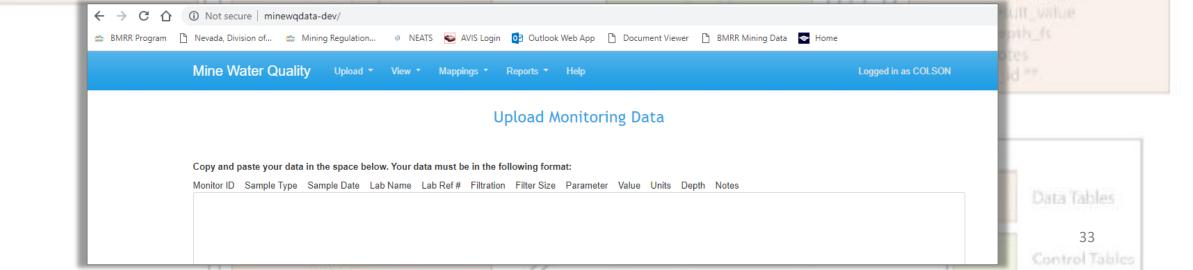


Figure 4. Newman, 2017

Design:

- SQL Structured query language
- Allows for use across many operating and computer systems
- For more information see:

Newman, C. 2017. **Design and Implementation of a Geochemical and Hydrologic Database for Nevada Mine sites**. Journal of the Nevada Water Resources Association, Summer 2017, p. 5-16. DOI: 10.22542/3. Copyright 2017 Nevada Water Resources Association



References

Literature Sources

¹Sources: https://www.nevadamining.org/reclamation-bonding-mining-responsibly-in-nevada/

²https://www.blm.gov/about/history/history-by-region/Nevada

³https://www.legendsofamerica.com/nv-comstocklode/

⁴https://investingnews.com/innspired/nevada-largest-gold-producer/

⁵Newman, C. 2017. Design and Implementation of a Geochemical and Hydrologic Database for Nevada Mine sites. Journal of the Nevada Water Resources Association, Summer 2017, p. 5-16. DOI: 10.22542/3. Copyright 2017 Nevada Water Resources Association

⁶https://minerals.usgs.gov/minerals/pubs/mcs/2018/mcs2018.pdf

Photo Sources

Slide 3: https://www.mininghistoryassociation.org/Tonopah.htm

Slide 4: https://motherboard.vice.com/en_us/article/yp34pj/the-mine-of-the-future-is-run-by-drones

Slide 6-9: https://https://forterrabp.com/structural-precast/case-studies/commercial/nevada-state-office-building-richard-h-bryan-building/

Slide 9: Literature Reference 5, Newman

Slide 18: https://www.waterloohydrogeologic.com/2012/06/22/what-is-modflow/

Thank you for your attention. Questions?

NDEP Website:

ndep.nv.gov/land/mining

